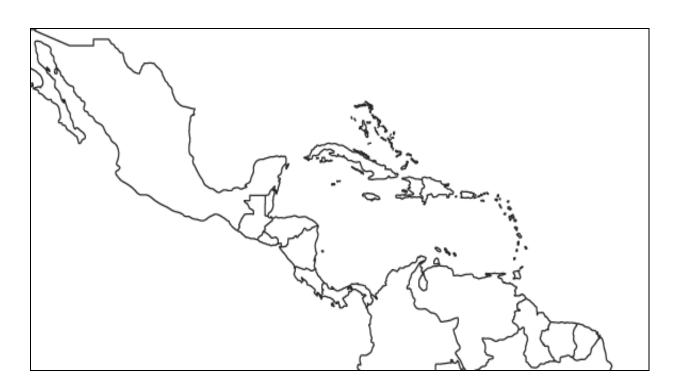
WORLD REGIONAL GEOGRAPHY PLACE NAMES FOR MAP QUIZ TWO

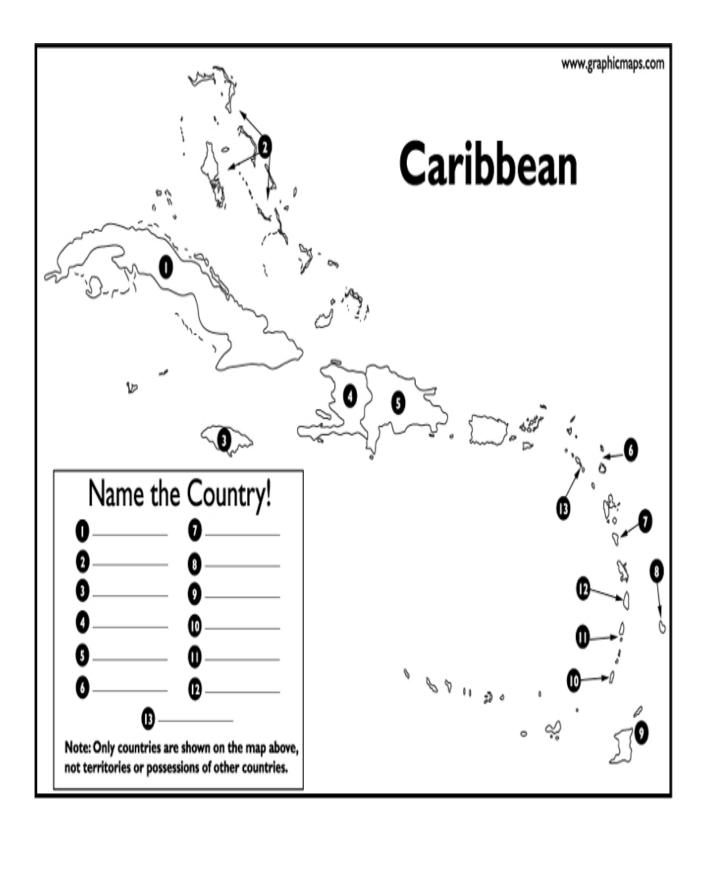
Learn and be prepared to demonstrate the location of the following political and physical features for map quiz number one. Use the Geography Coloring book along with the maps provided, and the resources found on our course website (including blank maps and practice quizzes) to ensure that you are thoroughly prepared.


HINT: the best way to learn these places is to make connections with the other information learned in class rather than memorizing random places without knowing the reasons behind their importance.

	their importance.	
POLITICAL FEATURES		
EUROPE		CARIBBEAN
Athens	Macedonia	Bahamas
Armenia	Madrid	Belize
Austria	Moldova	Cuba
Azerbaijan	Netherlands	Dominican Republic
Belarus	Northern Ireland	Guyana
Belgium	Norway	Haiti
Berlin	Paris	Jamaica
Bosnia & Herzegovina	Poland	Puerto Rico
Bulgaria	Portugal	Suriname
Croatia	Romania	Aruba
Czech Republic	Rome	Trinidad and Tobago
Denmark	Russia	Martinique
England	Scotland	St. Lucia
Estonia	Serbia	Barbados
Finland	Montenegro	Grenada
France	Sicily	Greater Antilles
Georgia	Slovakia	Lesser Antilles
Germany	Spain	Antigua and Barbuda
Greece	Sweden	Guantanmo Bay
Hungary	Switzerland	Havana
Iceland	Ukraine	Port-Au-Prince
Italy	Vienna	San Juan (Puerto Rico)
Latvia	Wales	Kingston (Jamaica)
Lithuania	Turkey	St. Kitts and Nevis
London	Kosovo	
Istanbul	Ireland	

PHYSICAL FEATURES		
EUROPE		CARIBBEAN
Adriatic Sea	River Thames	Gulf of Mexico
Albania	Mediterranean Sea	Caribbean Sea
Alps Mountains	Red Sea	Sierra Maestro
Baltic Sea		Antillean Volcanic
	Straight of Gibraltar	Arc
Black Sea	Aegean Sea	Tropic of Cancer
Danube River	Carpathian Mountains	
Iberian Peninsula	Po River	
North Sea	North European	
	Lowland	
Pyrenees Mountains	Apennine Mountains	
Rhine River	English Channel	
Urals Mountains	Seine River	
English Channel		







EUROPE

